

Route: 1537 | Morning

| Stop ID | Stop Name | Time | Stop ID | Stop Name | Time |
|---------|--------------------------------------|-------|---------|-----------|------|
| 46630 | Beaconhills College/Pakenham Rd | 08:26 | | | |
| 45628 | Parman Ave/Balmoral Way | 08:27 | | | |
| 45629 | Settlers Hill Rise Rise/Balmoral Way | 08:28 | | | |
| 45630 | McCaffery Rise/Balmoral Way | 08:29 | | | |
| 45604 | Argyle Ct/Eagle Dr | 08:30 | | | |
| 45605 | Union Ave/Eagle Dr | 08:31 | | | |
| 45606 | Eagle Dr/Ahern Rd | 08:32 | | | |
| 45608 | 26 Ash Cres | 08:33 | | | |
| 45863 | Osborn Gr/Kennedy Rd | 08:34 | | | |
| 21444 | Pakenham Hills PS/Army Rd | 08:35 | | | |
| 45583 | Emily Cl/Leigh Dr | 08:36 | | | |
| 45584 | Ben Dr/Leigh Dr | 08:37 | | | |
| 45586 | Caspian Chase Bvd/Leigh Dr | 08:38 | | | |
| 45587 | Volta Lane/Windermere Bvd | 08:39 | | | |
| 45588 | Windermere Bvd | 08:40 | | | |
| 45589 | Army Rd/Princes Hwy | 08:44 | | | |
| 3433 | James St/Princes Hwy | 08:48 | | | |
| 3434 | McGregor Rd/Princes Hwy | 08:49 | | | |
| 46629 | Pakenham Sec College | 08:50 | | | |
| | | | | | |
| | | | | | |
| | | | | | |
| | | | | | |

Times listed are estimated times only, it is advised to arrive at your stop earlier than the listed time to avoid missing your bus.

You can also download the Ventura Tracker app to view real time bus locations of all services

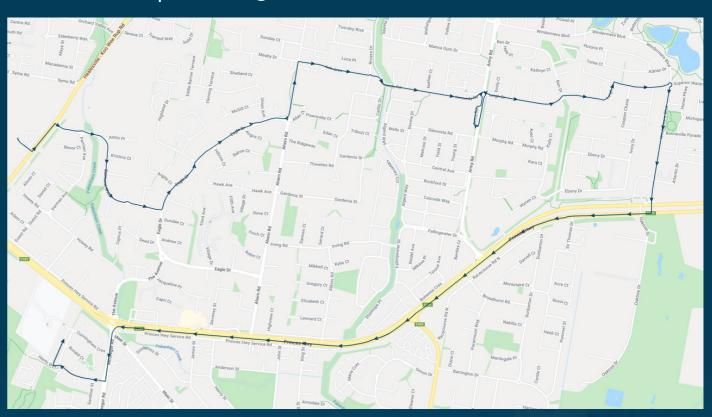






Pakenham Secondary College

Route: 1537 | Morning



TURN DIRECTIONS

Depart Beaconhills College, left Pakenham Rd, right Balmoral Way, left Eagle Dr, left Ahern Rd, right Ash Cres, into Kennedy Rd, right Army Rd, u-turn Army Rd, right Leigh Dr, right Windermere Blvd, right Princes Hwy, left McGregor Rd, right Cunningham Cres, left Henty Way, right Pakenham Secondary College



Route: 5259 (SBSC) | Morning

| | · | | | | |
|---------|--------------------------------------|-------|---------|-----------|------|
| Stop ID | Stop Name | Time | Stop ID | Stop Name | Time |
| | 720 Tynong North Rd | 07:35 | | | |
| | 586 Tynong North Rd | 07:37 | | | |
| | Mintern Rd/Tynong North Rd | 07:42 | | | |
| | 155 Tynong North Rd | 07:46 | | | |
| | 25 Bullen Rd | 07:48 | | | |
| | McInnes Rd/Clark Rd | 07:47 | | | |
| | Wheeler Rd/Fogarty Rd | 07:50 | | | |
| | Baroona Rd/Battunga Rd | 07:54 | | | |
| | St Joseph's Church/Koolbirra Rd | 07:56 | | | |
| | Wheller Rd/Snell Rd | 07:59 | | | |
| | 250 Moore Rd | 08:00 | | | |
| | Bessie Creek Rd/Moore Rd | 08:04 | | | |
| | 265 Bessie Creek Rd | 08:06 | | | |
| | Nar Nar Goon Primary School | 08:13 | | | |
| | Browning Rd/Seven Mile Rd | 08:14 | | | |
| | Chairo Christian College | 08:18 | | | |
| 46629 | Pakenham Sec College | 08:35 | | | |
| 44588 | Beaconhills College/Toomuc Valley Rd | 08:40 | | | |
| | | | | | |
| | | | | | |
| | | | | | |
| | | | | | |
| | | | | | |
| | | | | | |

Times listed are estimated times only, it is advised to arrive at your stop earlier than the listed time to avoid missing your bus.

You can also download the Ventura Tracker app to view real time bus locations of all services







Pakenham Secondary College

Route: 5259 (SBSC) | Morning



TURN DIRECTIONS

Via Tynong N Rd, right Clark Rd, right Wheeler Rd, left Fogarty Rd, left Battunga Rd, right Barongarook Rd N, left Wirragulla Rd, into Girrawheen Rd, left Koolbirra Rd, right Mirrabooka Rd, left Barongarook S, into Snell Rd, right Moore Rd, left Bessie Creek Rd, left Nar Nar Goon Connection Rd, right Nar Nar Goon Rd, into Main St, right Spencer St, right into Nar Nar Goon Primary School, left Spencer St, left Main St, into Seven Mile Rd, right Bald Hill Rd, right into Chairo Christian College, right Bald Hill Rd, right Healesville-Koo Wee Rup Rd, left Princes Hwy, left McGregor Rd, right Cunningham Cres, left Henty Way, right into Pakenham Secondary College, left Cunningham Cres, left McGregor Rd, left Princes Hwy, right Toomuc Valley Rd to Beaconhills College.



Route: 5261 (SBSC) | Morning

| Stop ID | Stop Name | Time | Stop ID | Stop Name | Time |
|---------|--------------------------------------|------------|----------------|---------------------------|--------|
| | Chestnut Hill Winery/Pakenham Rd | 07:32 | | | |
| | Halcyon Gr/Paternoster Rd | 07:38 | | | |
| | Bailey Rd/Paternoster Rd | 07:40 | | | |
| | Ladd Sq/Beaconsfield-Emerald Rd | 07:42 | | | |
| | Bimbimbie Dr | 07:46 | | | |
| | Quamby Rd/Beaconsfield-Emerald Rd | 07:56 | | | |
| | Cardinia Hotel | 07:58 | | | |
| | Officer Rd/Browns Rd | 08:08 | | | |
| | Opp 317 Brown Rd | 08:11 | | | |
| 44588 | Beaconhills College/Toomuc Valley Rd | 08:25 | | | |
| 16629 | Pakenham Sec College | 08:30 | | | |
| | | | | | |
| | | | | | |
| | | | | | |
| | | | | | |
| | | | | | |
| | | | | | |
| | | | | | |
| | | | | | |
| | | | | | |
| | | | | | |
| | | | | | |
| | | | | | |
| | | | | | |
| | | | _ | | |
| | | | | | |
| | | | | | |
| | | | | | |
| | | | | | |
| | | | | | |
| | | | 1 | | |
| | | | | | |
| 750万字 | | | | | PO PUL |
| Times | listed are estimated tim | as only it | t is advised t | o arrive at your stop ear | lior |
| Tilles | than the listed | | | | iiei |

than the listed time to avoid missing your bus.

You can also download the Ventura Tracker app to view real time bus locations of all services

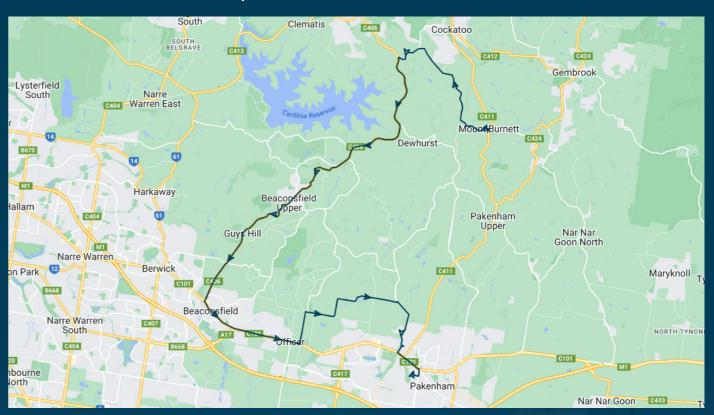






Pakenham Secondary College

Route: 5261 (SBSC) | Morning



TURN DIRECTIONS

Via Pakenham Rd, left Paternoster Rd, left Beaconsfield-Emerald Rd, left Princes Hwy, left Princes Hwy, left Starling Rd, right Brown Rd, right Toomuc Valley Rd to Beaconhills College, continue Toomuc Valley Rd, left Princes Hwy, right McGregor Rd, right Cunningham Cres to Pakenham Secondary College.



Route: 5260 (SBSC) | Morning

| | , , , , | , | | | |
|---------|----------------------------------|-------|---------|-----------|------|
| Stop ID | Stop Name | Time | Stop ID | Stop Name | Time |
| | Murray Rd/Tynong-Bayles Rd | 07:32 | | | |
| | Bayles Recreation Reserve | 07:37 | | | |
| | 3480 Ballarto Rd | 07:41 | | | |
| | 40 Bunyip River Rd | 07:44 | | | |
| | Nine Mile Rd/Bunyip River Rd | 07:52 | | | |
| | 585 Nine Mile Rd | 07:53 | | | |
| | 405 Nine Mile Rd | 07:57 | | | |
| | Lot 1 Nine Mile Rd | 07:59 | | | |
| | Nar Nar Goon Primary School | 08:09 | | | |
| | St James Catholic Primary School | 08:11 | | | |
| | 44 Pinehill Dr | 08:23 | | | |
| | 29 Ryan Rd | 08:25 | | | |
| 46629 | Pakenham Sec College | 08:33 | | | |
| | | | | | |
| | | | | | |
| | | | | | |
| | | | | | |
| | | | | | |
| | | | | | |
| | | | | | |
| | | | | | |
| | | | | | |
| | | | | | |
| | | | | | |
| | | | | | |
| | | | | | |
| | | | | | |
| | | | | | |
| | | | | | |
| | | | | | |

Times listed are estimated times only, it is advised to arrive at your stop earlier than the listed time to avoid missing your bus.

You can also download the Ventura Tracker app to view real time bus locations of all services







Pakenham Secondary College

Route: 5260 (SBSC) | Morning



TURN DIRECTIONS

Via Tynong-Bayles Rd, right Koo Wee Rup-Longwarry Rd, right Ballarto Rd, right Seven Mile Rd, right Bunyip River Rd, left Nice Mile Rd, left Carney St, left Main St, left Spencer St, right into Nar Nar Goon Primary School ,eft Spencer St, right Main St, into Nar Nar Goon Rd, right into St James Catholic Primary School, left Nar Nar Goon Rd, right Nar Nar goon Connection Rd, left Princes Hwy, left Ryan Rd, right Pinehill Dr, left Ryan Rd, left Princes Hwy, left McGregor Rd, right Cunningham Cres, left Henty Way to Pakenham Secondary College.



Route: 5256 (SBSC) | Morning

| Stop ID | Stop Name | Time | Stop ID | Stop Name | Time |
|---------|--------------------------------------|-------------|--------------|--------------------------|-----------|
| Stop ID | Stop Name | Time | Stop ID | Stop Name | Time |
| | 30 Shelton Rd | 07:55 | | | |
| | Shelton Rd/Bourkes Creek Rd | 08:05 | | | |
| | Buckland Ln/Bourkes Creek Rd | 08:07 | | | |
| | Pakenham Upper CFA | 08:10 | | | |
| 44798 | 590 Pakenham Rd (44798) | 08:11 | | | |
| 44799 | Pakenham Upper General Store | 08:12 | | | |
| 44800 | Lilliput Ln/Army Rd | 08:13 | | | |
| | 85 Army Settlement Rd | 08:16 | | | |
| 21444 | Pakenham Hills PS/Army Rd | 08:25 | | | |
| 46629 | Pakenham Sec College | 08:40 | | | |
| 44588 | Beaconhills College/Toomuc Valley Rd | 08:45 | | | |
| | | | | | |
| | | | | | |
| | | | | | |
| | | | | | |
| | | | | | |
| | | | | | |
| | | | | | |
| | | | | | |
| | | | | | |
| | | | | | |
| | | | | | |
| | | | | | |
| | | | | | |
| | | | | | |
| | | | | | |
| | | | | | |
| | | | | | |
| | | | | | |
| | | | | | |
| | | | | | |
| | | | | | |
| 不包建計。 | | | all he hear | | C 24 1828 |
| Times | listed are estimated tim | es only, it | is advised t | o arrive at your stop ea | rlier |

Times listed are estimated times only, it is advised to arrive at your stop earlied than the listed time to avoid missing your bus.

You can also download the Ventura Tracker app to view real time bus locations of all services

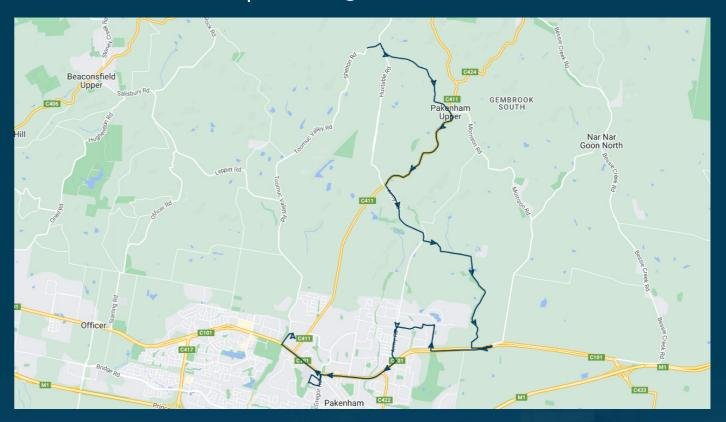






Pakenham Secondary College

Route: 5256 (SBSC) | Morning



TURN DIRECTIONS

Via Shelton Rd, right Bourkes Creek Rd, left Bourkes Creek Rd, right Pakenham Rd, left Army Rd, left Army Settlement Rd, right Deep Creek Rd, left Princes Hwy, u-turn at Dore Rd to Princes Hwy, right Windermere Blvd, left Leigh Dr, left Leigh Dr, left Army Rd, right Princes Hwy, left McGregor Rd, right Cunningham Cres to Pakenham Secondary College, left Cunningham Cres, left McGregor Rd, left Princes Hwy, right Toomuc Valley Rd to Beaconhills College,



Route: 5258 (SBSC) | Morning

| Stop ID | Stop Name | Time | Stop ID | Stop Name | Time |
|---------|--------------------------------------|-------|---------|-----------|------|
| | Suellen Ln/Dore Rd | 07:40 | | | |
| | Nar Nar Goon North Hall/Dore Rd | 07:44 | | | |
| | 245 Bessie Creek Rd | 07:48 | | | |
| | Warner Rd/Seymour Rd | 07:50 | | | |
| | 325 Seymour Rd | 07:52 | | | |
| | Seymour Rd/Dore Rd | 07:55 | | | |
| | 10 Morison Rd | 07:58 | | | |
| | 100 Morrison Rd | 08:00 | | | |
| | Gordon Rd/Morrison Rd | 08:02 | | | |
| | General Store/Morrison Rd | 08:05 | | | |
| 1801 | Bellbird Crt/Army Rd | 08:13 | | | |
| 1444 | Pakenham Hills PS/Army Rd | 08:15 | | | |
| 5629 | Pakenham Sec College | 08:20 | | | |
| 5609 | St.Patricks's School/The Avenue | 08:23 | | | |
| 4588 | Beaconhills College/Toomuc Valley Rd | 08:30 | | | |
| | Pakenham Consolidated School | 08:35 | | | |
| | | | | | |
| | | | | | |
| | | | | | |
| | | | | | |
| | | | | | |
| | | | | | |
| | | | | | |
| | | | | | |
| | | | | | |
| | | | | | |
| | | | | | |
| | | | | | |

Times listed are estimated times only, it is advised to arrive at your stop earlier than the listed time to avoid missing your bus.

You can also download the Ventura Tracker app to view real time bus locations of all services







Pakenham Secondary College

Route: 5258 (SBSC) | Morning



TURN DIRECTIONS

Via Dore Rd, right Bessie Creek Rd, right Seymour Rd, right Dore Rd, left Morrison Rd, left Pakenham Rd, left Army Rd, right Princes Hwy, left McGregor Rd, right Cunningham Cres to Pakenham Secondary College, left Cunningham Cres, left McGregor Rd, into The Avenue, u-turn at Eagle Dr to The Avenue, right Princes Hwy, right Toomuc Valley Rd to Beaconhills College, right Toomuc Valley, right Syme Rd, right Pakeham Rd, left Princes Hwy, right Rundell Way to Pakenham Consolidated School.



Route: 1536 | Afternoon

| Stop ID | Stop Name | Time | Stop ID | Stop Name | Time |
|---------|------------------------------------|-------|---------|------------------------------------|-------|
| 46629 | Pakenham Sec College | 15:25 | 3027 | St Paul Apostle South School | 16:30 |
| 46630 | Beaconhills College/Pakenham Rd | 15:30 | 3028 | Endeavour Hills SC | 16:30 |
| 3467 | Berwick Shops/High St | 15:45 | 823 | Cavendish Ct/Mossgiel Park Dr | 16:31 |
| 3468 | York Rd/Princes Hwy | 15:46 | 27790 | Barry Simon Reserve/Gleneagles Dr | 16:34 |
| 3469 | Wilson Botanic Park/Princes Hwy | 15:47 | 830 | Shetland St/Gleneagles Dr | 16:35 |
| 3470 | William Rd/Princes Hwy | 15:49 | 831 | Reema Bvd/Gleneagles Dr | 16:35 |
| 4216 | Cyril Molyneux Reserve/Princes Hwy | 15:50 | 2948 | Maryrose Cres/Reema Bvd | 16:36 |
| 4217 | Richardson St/Princes Hwy | 15:53 | 2955 | Gleneagles Sec Col/Reema Bvd | 16:37 |
| 4218 | Lloyd Ave/Princes Hwy | 15:54 | 2956 | Chantell Ave/Hanna Dr | 16:38 |
| 4219 | Stewart Ave/Princes Hwy | 15:55 | 14610 | Thomas Mitchell Dr/Hallam North Rd | 16:40 |
| 4221 | Webb St/Princes Hwy | 15:57 | 46631 | James Cook Dr/Hallam North Rd | 16:40 |
| 21026 | Fountain Gate SC - Bay 3 | 16:00 | | | |
| 4223 | Springwood Ave/Princes Hwy | 16:01 | | | |
| 4327 | Max Pawsey Reserve/Princes Hwy | 16:02 | | | |
| 4224 | Fountain Gate Tennis Club | 16:04 | | | |
| 4225 | Tinks Rd/Princes Hwy | 16:05 | | | |
| 4226 | Hinrichsen Dr/Princes Hwy | 16:06 | | | |
| 4227 | Fitzgerald Rd/Princes Hwy | 16:08 | | | |
| 4228 | Princes Hwy/Belgrave-Hallam Rd | 16:10 | | | |
| 51351 | Frawley Rd/Belgrave-Hallam Rd | 16:12 | | | |
| 51349 | Hallam North Rd/Belgrave-Hallam Rd | 16:16 | | | |
| 14611 | Hensley Ct/Conran Ave | 16:19 | | | |
| 27802 | Thomas Mitchell Dr/Conran Ave | 16:20 | | | |
| 14612 | Denton Dr/Thomas Mitchell Dr | 16:21 | | | |
| 14613 | John Fawkner Dr/Thomas Mitchell Dr | 16:23 | | | |
| 3021 | Southern Cross PS/John Fawkner Dr | 16:24 | | | |
| 3022 | Sydney Parkinson Reserve | 16:25 | | | |
| 3023 | Ravenhill Cres/James Cook Dr | 16:25 | | | |
| 3024 | Hutchins Ave/Matthew Flinders Ave | 16:27 | | | |
| 3025 | 23 Matthew Flinders Ave | 16:27 | 1 | | |
| 3026 | Hunter Rise/Matthew Flinders Ave | 16:28 | | | |
| | | | | | |

Times listed are estimated times only, it is advised to arrive at your stop earlier than the listed time to avoid missing your bus.

You can also download the Ventura Tracker app to view real time bus locations of all services

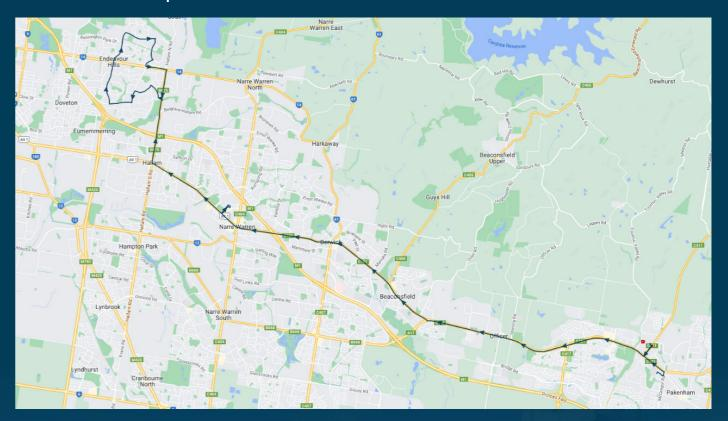






Pakenham Secondary College

Route: 1536 | Afternoon



TURN DIRECTIONS

Depart Pakenham Secondary College, left Cunningham Cres, left McGregor Rd, left Prince Hwy, right Healesville-Koo Wee Rup Road, left into Beaconhills College, right Healesville-Koo Wee Rup Road, right Princes Hwy, right Princes Hwy, right Overland Dr, right Overland Dr, left into Fountain Gate SC, left Overland Dr, right Princes Hwy, right Belgrave-Hallam Road, left James Cook Dr, right Conran Ave, left Thomas Mitchell Dr, left John Fawkner Dr, right James Cook Dr, right Matthew Flinders Ave, Into Mossgiel Park Dr, right Gleneagles Dr, right Reema Blvd, right Hanna Dr, left Heatherton Rd, right Hallam N Rd to Capra Court.



Route: 1538 | Afternoon

| Stop ID | Stop Name | Time | Stop ID | Stop Name | Time |
|---------|---------------------------------|-------|---------|-----------|------|
| 46629 | Pakenham Sec College | 15:25 | | | |
| 45609 | St.Patricks's School/The Avenue | 15:27 | | | |
| 45604 | Argyle Ct/Eagle Dr | 15:29 | | | |
| 45605 | Union Ave/Eagle Dr | 15:31 | | | |
| 45606 | Eagle Dr/Ahern Rd | 15:31 | | | |
| 45608 | 26 Ash Cres | 15:33 | | | |
| 45863 | Osborn Gr/Kennedy Rd | 15:33 | | | |
| 21444 | Pakenham Hills PS/Army Rd | 15:35 | | | |
| 45583 | Emily Cl/Leigh Dr | 15:35 | | | |
| 45584 | Ben Dr/Leigh Dr | 15:37 | | | |
| 45586 | Caspian Chase Bvd/Leigh Dr | 15:37 | | | |
| 45587 | Volta Lane/Windermere Bvd | 15:40 | | | |
| 45588 | Windermere Bvd | 15:40 | | | |
| 45589 | Army Rd/Princes Hwy | 15:40 | | | |
| | | | | | |
| | | | | | |
| | | | | | |
| | | | | | |
| | | | | | |
| | | | | | |

Times listed are estimated times only, it is advised to arrive at your stop earlier than the listed time to avoid missing your bus.

You can also download the Ventura Tracker app to view real time bus locations of all services

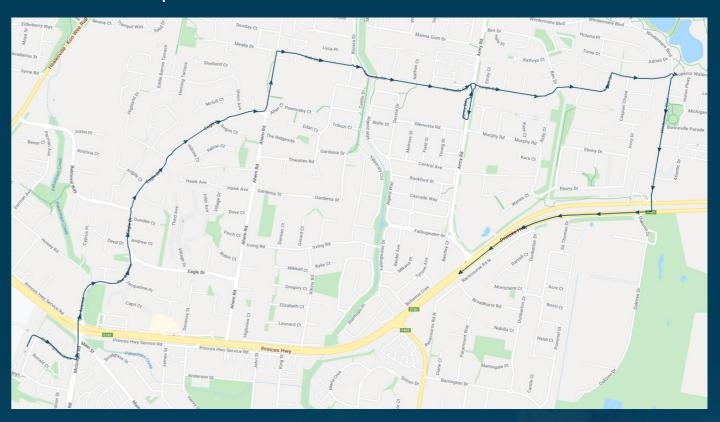






Pakenham Secondary College

Route: 1538 | Afternoon



TURN DIRECTIONS

Depart Pakenham Secondary College, left Cunningham Cres, left McGregor Rd, into The Avenue, into Eagle Dr, left Ahern Rd, right Ash Cres, become Kennedy Rd, right Army Rd, right Pakenham Hills Primary School, left Army Rd, right Leigh Dr, right Leigh Dr, right Windermere Blvd, right Princes Hwy



Route: 5259 (SBSC) | Afternoon

| orec. | 3237 (3330) 1111 | | | | |
|---------|--------------------------------------|-------|---------|-----------|------|
| Stop ID | Stop Name | Time | Stop ID | Stop Name | Time |
| 44588 | Beaconhills College/Toomuc Valley Rd | 15:30 | | | |
| 46629 | Pakenham Sec College | 15:35 | | | |
| | Oakview Ln/Bald Hill Rd | 15:48 | | | |
| | Chairo Christian College | 15:49 | | | |
| | Nar Nar Goon Primary School | 15:55 | | | |
| | 265 Bessie Creek Rd | 16:12 | | | |
| | Croft Rd/Moore Rd | 16:15 | | | |
| | Yarrabubba Rd/Moore Rd | 16:18 | | | |
| | Moore Rd/Snell Rd | 16:19 | | | |
| | Wheeler Rd/Snell Rd | 16:20 | | | |
| | St Joseph's Church/Koolbirra Rd | 16:24 | | | |
| | Baroonga Rd/Battunga Rd | 16:27 | | | |
| | 25 Bullen Rd | 16:34 | | | |
| | McInnes Rd/Clark Rd | 16:35 | | | |
| | 155 Tynong North Rd | 16:37 | | | |
| | 545 Tynong North Rd | 16:46 | | | |
| | 586 Tynong North Rd | 16:47 | | | |
| | 720 Tynong North Rd | 16:50 | | | |
| | | | | | |
| | | | | | |
| | | | | | |
| | | | | | |
| | | | | | |
| | | | | | |
| | | | | | |

Times listed are estimated times only, it is advised to arrive at your stop earlier than the listed time to avoid missing your bus.

You can also download the Ventura Tracker app to view real time bus locations of all services

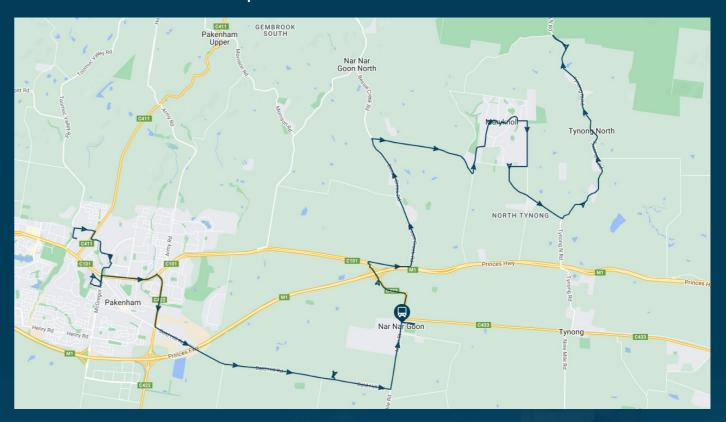






Pakenham Secondary College

Route: 5259 (SBSC) | Afternoon



TURN DIRECTIONS

Depart Beaconhills College via right Toomuc Valley Rd, right Syme Rd, right Healesville-Koo Wee Rup Rd, left Balmoral Way, right Eagle Dr, right The Avenue, into McGregor Rd, right Cunningham Cres to Pakenham Secondary College, left Cunningham Cres, left McGregor Rd, right Princes Hwy, right Healesville Koo Wee Rup Rd, left Bald Hill R, left into Chairo Christian College, left Bald Hill Rd, left Seven Mile Rd, into Main St, right Spencer St, right into Nar Nar Goon Primary School, left Spencer St, right Main St, into Nar Nar Good Rd, left Nar Nar Goon Connection Rd, right Bessie Creed Rd, right Moore Rd, left Snell Rd, into Barongarook Rd S, left Mirrabooka Rd, left Koolbirra Rd, right Girrawheen Rd, into Wirragulla Rd, right and left to Barongarook Rd N, left Battunga Rd, right Fogarty Rdright Wheeler Rd, left Bullen Rd, left Clark Rd, left Tynong N Rd, u-turn at Pooley Rd back on Tynong Rd to 720Tynong N Rd.



Route: 5261 (SBSC) | Afternoon

| Stop ID | Stop Name | Time | Stop ID | Stop Name | Time |
|---------|--------------------------------------|-------|---------|-----------|-------|
| 46629 | Pakenham Sec College | 15:30 | | | |
| 44588 | Beaconhills College/Toomuc Valley Rd | 15:30 | | | |
| | 317 Brown Rd | 15:41 | | | |
| | Starling Rd/Brown Rd | 15:43 | | | |
| | Cardinia Hotel | 15:53 | | | |
| | Blue Vein Cafe | 15:56 | | | |
| | Elephant Rock | 16:04 | | | |
| | Ladd Sq/Beaconsfield-Emerald Rd | 16:13 | | | |
| | Bailey Rd/Paternoster Rd | 16:14 | | | |
| | Halcyon Gr/Paternoster Rd | 16:16 | | | |
| | Chestnut Hill Winery/Pakenham Rd | 16:20 | | | |
| | | | | | |
| | | | | | |
| | | | | | |
| | | | | | |
| | | | | | |
| | | | | | |
| | | | | | |
| | | | | | |
| | | | | | |
| | | | | | |
| | | | | | |
| | | | | | |
| | | | | | |
| | | | | | |
| | | | | | |
| | | | | | |
| | | | | | |
| | | | | | |
| | | | y . | | |
| | | | | | |
| | | | | | |
| Times | listed are estimated tim | | | | rlier |

You can also download the Ventura Tracker app to view real time bus locations of all services

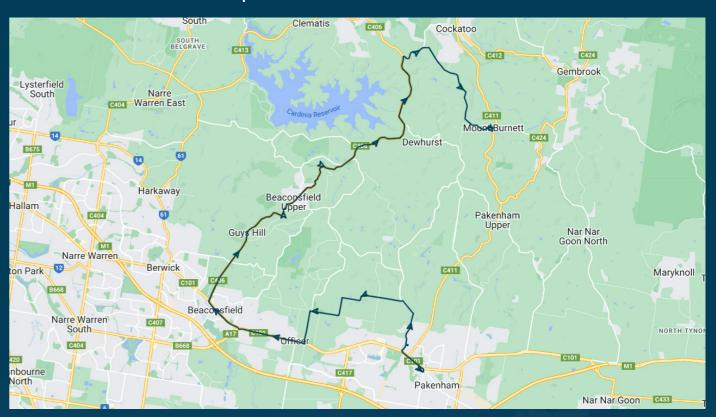






Pakenham Secondary College

Route: 5261 (SBSC) | Afternoon



TURN DIRECTIONS

Depart Pakenham Secondary College, left Cunningham Cres, left McGregor Rd, left Princes Hwy, right Toomuc Valley Rd to Beaconhills College, right Toomuc Valley Rd, left Brown Rd, left Starling Rd, right Princes Hwy, right Princes Hwy, right Beaconsfield-Emerald Rd, right Paternoster Rd, right Pakenham Rd to Chestnut Hill Winery.



Route: 5260 (SBSC) | Afternoon

| Stop ID | Stop Name | Time | Stop ID | Stop Name | Time |
|---------|--|--------|---------|---|-------|
| 46629 | Pakenham Sec College | 15:40 | | | |
| | 44 Pinehill Dr | 15:50 | | | |
| | 29 Ryan Rd | 15:52 | | | |
| | St James Catholic Primary School | 16:03 | | | |
| | Nar Nar Goon Primary School | 16:06 | | | |
| | Lot 1 Nine Mile Rd | 16:18 | | | |
| | 405 Nine Mile Rd | 16:21 | | | |
| | 585 Nine Mile Rd | 16:25 | | | |
| | Bunyip River Rd/Nine Mile Rd | 16:25 | | | |
| | 40 Bunyip River Rd | 16:35 | | | |
| | 3480 Ballarto Rd | 16:38 | | | |
| | Tynong-Bayles Rd | 16:45 | | | |
| | Murray Rd/Tynong-Bayles Rd | 16:50 | | | |
| | | | | | |
| | | | | | |
| | | | | | |
| | | | | | |
| | | 4 7 11 | | | |
| Times | listed are estimated tin than the liste | | | o arrive at your stop ea g your bus. | rlier |

You can also download the Ventura Tracker app to view real time bus locations of all services







Pakenham Secondary College

Route: 5260 (SBSC) | Afternoon



TURN DIRECTIONS

Depart Pakenham Secondary College, left Cunningham Cres, left McGregor Rd, right Princes Hwy, right Ryan Rd, right Pinehill Rd, left Ryan Rd, right Princes Hwy, right Nar Nar Goon Connection Rd, left Nar Nar Goon Rd, right into St James Catholic Primary School, left Nar Nar Goon Rd, into Main St, left Spencer St, right into Nar Nar Goon Primary School, left Spencer St, right Main St, right Carney St, into Nar Nar goon-Longwarry Rd, right Nine Mile Rd, right Bunyip River Rd, left Seven Mile Rd, left Ballarto Rd, left Koo Wee Rup-Longwarry Rd, left Tynong-Bayles Rd to Murray Rd.



Route: 5256 (SBSC) | Afternoon

| Stop ID | Stop Name | Time | Stop ID | Stop Name | Time |
|---------|--------------------------------------|-----------|--------------|-------------|-------------------|
| 44588 | Beaconhills College/Toomuc Valley Rd | 15:30 | | | |
| 46629 | Pakenham Sec College | 15:35 | | | |
| 21444 | Pakenham Hills PS/Army Rd | 15:40 | | | |
| | 85 Army Settlement Rd | 15:56 | | | |
| 44806 | Reynolds Rd/Army Rd | 15:59 | | | |
| 44807 | Crosby Rd/Pakenham Rd | 16:00 | | | |
| | Buckland Ln/Bourkes Creek Rd | 16:05 | | | |
| | Shelton Rd/Bourkes Creek Rd | 16:07 | | | |
| | 30 Shelton Rd | 16:08 | | | |
| | | | | | |
| | | | | | |
| | | | | | |
| | | | | | |
| | | | | | |
| | | | | | |
| | | | | | |
| | | | | | |
| | | | | | |
| | | | | | |
| | | | | | |
| | | | | | |
| | | | | | |
| | | | | | |
| | | | | | |
| | | | | | |
| | | | | | |
| | | | | | |
| | | | | | |
| | | | | | |
| | | | | | |
| | | | | | |
| 6.4 E#/ | | | | | |
| | | | | | The second second |
| Times | listed are estimated tim | | | | rlier |
| | than the listed | time to a | avoid missin | a vour bus. | |

You can also download the Ventura Tracker app to view real time bus locations of all services

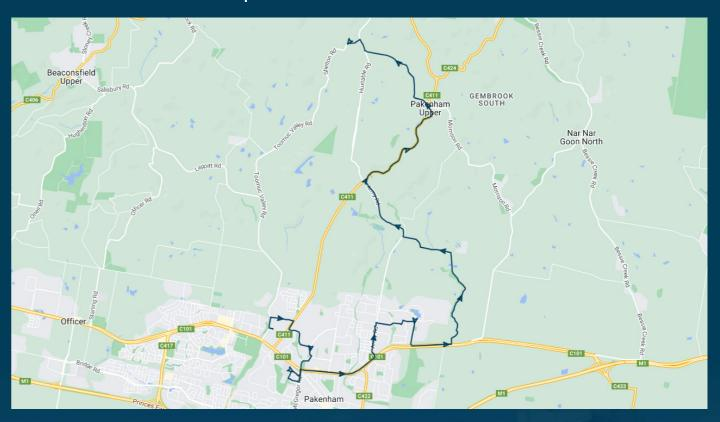






Pakenham Secondary College

Route: 5256 (SBSC) | Afternoon



TURN DIRECTIONS

Depart Beaconhills College via right Toomuc Rd, right Syme Rd, right Healesville-Koo Wee Rup Rd, right Balmoral Way, right Eagle Dr, right The Avenue, into McGregor Rd, right Cunningham Cres to Pakenham Secondary College, left Cunningham Cres, left McGregor Rd, right Pinces Hwy, left Army Rd, left into Pakenham Hills Primary School, left Army Rd, right Leigh Dr, right Windermere Blvd, left Princes Hwy, left Deep Creek Rd, Army Settlement Rd, right Army Rd, right Healesville-Koo Wee Rup Rd, left Bourkes Creek Rd, left Shelton Rd to 30 Shelton Rd.



Route: 5258 (SBSC) | Afternoon

| Houte. 3230 (3D3C) Arterioon | | | | | |
|--------------------------------|--------------------------------------|-------|---------|-----------|------|
| Stop ID | Stop Name | Time | Stop ID | Stop Name | Time |
| 46629 | Pakenham Sec College | 15:25 | | | |
| 45609 | St.Patricks's School/The Avenue | 15:28 | | | |
| 44588 | Beaconhills College/Toomuc Valley Rd | 15:33 | | | |
| | Pakenham Consolidated School | 15:40 | | | |
| 21444 | Pakenham Hills PS/Army Rd | 15:50 | | | |
| 44804 | Bellbird Cl/Army Rd | 15:53 | | | |
| | 420 Morrison Rd | 16:00 | | | |
| | Gordon Rd/Morrison Rd | 16:03 | | | |
| | 100 Morrison Rd | 16:09 | | | |
| | 10 Morrison Rd | 16:09 | | | |
| | Dore Rd/Seymour Rd | 16:12 | | | |
| | 325 Seymour Rd | 16:15 | | | |
| | Warner Rd/Seymour Rd | 16:18 | | | |
| | 245 Bessie Creek Rd | 16:21 | | | |
| | Nar Nar Good North Hall/Dore Rd | 16:25 | | | |
| | Suellen Ln/Dore Rd | 16:30 | | | |
| | | | | | |
| | | | | | |
| | | | | | |
| | | | | | |
| | | | | | |
| | | | | | |
| | | | | | |
| | | | | | |
| | | | | | |

Times listed are estimated times only, it is advised to arrive at your stop earlier than the listed time to avoid missing your bus.

You can also download the Ventura Tracker app to view real time bus locations of all services

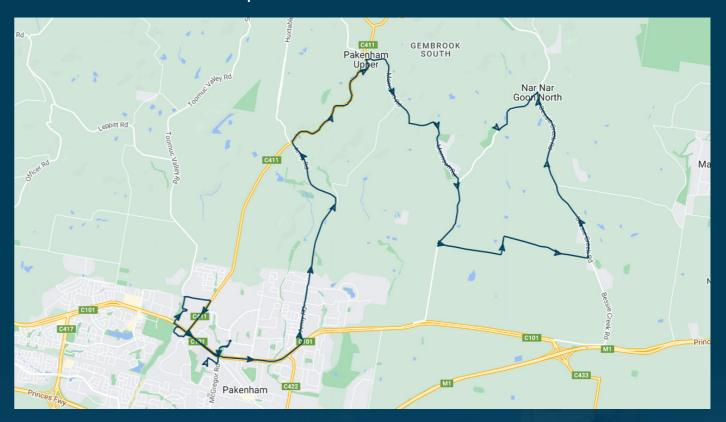






Pakenham Secondary College

Route: 5258 (SBSC) | Afternoon



TURN DIRECTIONS

Depart Pakenham Secondary College, left Cunningham Cres, left McGregor Rd, into The Avenue, u-turn at Eagle Dr back on The Avenue, right Princes Hwy, right Toomuc Valleuy Rd to Beaconhills College, right Toomuc Valley Rd, right Syme Rd, right Healesville-Koo Wee Rup Rd, right Princes Hwy, left Rundell Way to Pakenham Consolidated School, left Duncan Dr, right Princes Hwy, left Army Rd, right Pakenham Rd, right Morrison Rd, right Dore Rd, left Seymour Rd, left Bessie Creek Rd, left Dore Rd to Suellen Ln.