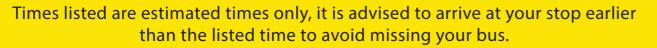


Warrandyte Secondary College Route: 2636 | Morning

| 46594Norwood Secondary College08:058487Byron Street08:058488Jeffrey Drive08:058489Nestan Drive08:064432Oban Road North08:07 | |
|---|--|
| 8488 Jeffrey Drive 08:05 8489 Nestan Drive 08:06 4432 Oban Road North 08:07 | |
| 8489 Nestan Drive 08:06 4432 Oban Road North 08:07 | |
| 4432 Oban Road North 08:07 | |
| | |
| | |
| 4431 Towerhill Dr 08:08 | |
| 4430 Tortice Dr 08:09 | |
| 8500 Quambee Reserve 08:09 | |
| 8502 Warranwood Road 08:10 | |
| 8503 Clearwood Close 08:11 | |
| 8628 Narr-Maen Drive 08:13 | |
| 8629 McAdam Square 08:13 | |
| 10160 Luther College 08:14 | |
| 46239 Campaspe Drive 08:14 | |
| 46240 James Milne Drive 08:15 | |
| 12277 Layfield Street 08:17 | |
| 12276 Charles Smith Drive 08:17 | |
| 12275 Holloway Road 08:18 | |
| 12274 Yarra Road 08:19 | |
| 12273 St Johns Road 08:20 | |
| 14360 Toppings Road 08:22 | |
| 14361 Jumping Creek Road 08:23 | |
| 23189 Jumping Creek Road 08:24 | |
| 14362 Yarra Road 08:25 | |
| 4401 Warrandyte Reserve 08:39 | |
| 44633 Warrandyte High School 08:45 | |
| | |

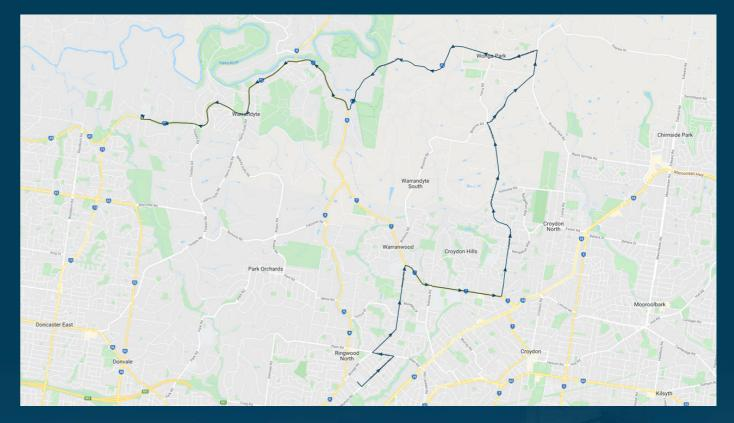


You can also download the Ventura Tracker app to view real time bus locations of all services





Warrandyte Secondary College Route: 2636 | Morning



TURN DIRECTIONS

Depart Norwood Secondary College via Byron Street, left Mullum Mullum Road, left Oban Road, right Wonga Road, right into Warranwood Road into Plymouth, left Yarra Road, right Homestead Road, left Jumping Creek Road, right Ringwood-Warrandyte Road into Yarra Street into Heidelberg-Warrandyte Road to Warrandyte High School

To view our list of live tracked services, visit www.venturabus.com.au



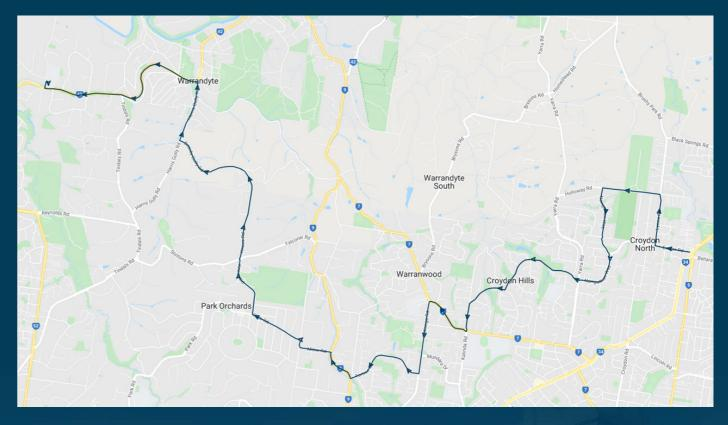


Warrandyte Secondary College Route: 2702 | Morning

| 46562Maroondah Hwy/Exeter Rd07:5014399Exeter Rd/Lyons Rd07:5114398Turkeith Cres/Lyons Rd07:5114396Holloway Rd/Lyons Rd07:5249060Nangathan Way/Holloway Rd07:5446237James Milne Dr/Yarra Rd07:5946239Campaspe Dr/Yarra Rd07:598772Midhurst Rd/Plymouth Rd08:008771Sandgate Ave/Plymouth Rd08:0145633Yarra Valley Grammar08:038764Leena Ct/Warranwood Rd08:0522846Warranwood Rd/Wonga Rd08:068761Quambee Reserve/Monga Rd08:068761Quambee Reserve/Monga Rd08:064429Bramley Dr/Tortice Dr08:084428Cutler Ct/Tortice Dr08:084428Cutler Ct/Tortice Dr08:094401Warranvholt Reserve08:24 | Stop ID | Stop Name | Time | Stop ID | Stop Name | Time |
|---|---------|---------------------------|-------|---------|-----------|------|
| 14398Turkeith Cres/Lyons Rd07.5114396Holloway Rd/Lyons Rd07.5249060Nangathan Way/Holloway Rd07.5446237James Milne Dr/Yarra Rd07.5946239Campaspe Dr/Yarra Rd08.008771Sandgate Ave/Plymouth Rd08.0146563Yarra Valley Grammar08.038764Leena Ct/Warranwood Rd08.0444634Warranwood Rd/Wonga Rd08.058762Djundaly Rise/Wonga Rd08.058761Quambee Reserve/Wonga Rd08.064429Bramley Dr/Tortice Dr08.084428Cutler Ct/Tortice Dr08.084428Cutler Ct/Tortice Dr08.094401Warrandyte Reserve08.09 | 46562 | Maroondah Hwy/Exeter Rd | 07:50 | | | |
| 14396Holloway Rd/Lyons Rd07:5249060Nangathan Way/Holloway Rd07:5446237James Milne Dr/Yarra Rd07:5846239Campaspe Dr/Yarra Rd07:598772Midhurst Rd/Plymouth Rd08:008771Sandgate Ave/Plymouth Rd08:0146563Yarra Valley Grammar08:038764Leena Ct/Warranwood Rd08:054634Warranwood Rd/Wonga Rd08:058762Djundaly Rise/Wonga Rd08:068761Quambee Reserve/Wonga Rd08:064429Bramley Dr/Tortice Dr08:084065Ganton Ct/Tortice Dr08:084428Cutler Ct/Tortice Dr08:094401Warrandyte Reserve08:24 | 14399 | Exeter Rd/Lyons Rd | 07:51 | | | |
| 49060Nangathan Way/Holloway Rd07:5446237James Milne Dr/Yarra Rd07:5846239Campaspe Dr/Yarra Rd08:008772Midhurst Rd/Plymouth Rd08:018771Sandgate Ave/Plymouth Rd08:0146563Yarra Valley Grammar08:038764Leena Ct/Warranwood Rd08:0522846Warranwood Rd/Wonga Rd08:058761Quambee Reserve/Wonga Rd08:068761Quambee Reserve/Wonga Rd08:064429Bramley Dr/Tortice Dr08:084428Cutler Ct/Tortice Dr08:084428Kuranydte Reserve08:094401Warrandyte Reserve08:02 | 14398 | Turkeith Cres/Lyons Rd | 07:51 | | | |
| 46237James Milne Dr/Yarra Rd07:5846239Campaspe Dr/Yarra Rd07:598772Midhurst Rd/Plymouth Rd08:008771Sandgate Ave/Plymouth Rd08:0146563Yarra Valley Grammar08:038764Leena Ct/Warranwood Rd08:0522846Warranwood Rd/Wonga Rd08:058762Djundaly Rise/Wonga Rd08:068761Quambee Reserve/Wonga Rd08:064429Bramley Dr/Tortice Dr08:084428Cutler Ct/Tortice Dr08:094401Warrandyte Reserve08:24 | 14396 | Holloway Rd/Lyons Rd | 07:52 | | | |
| 46239Campaspe Dr/Yara Rd07:598772Midhurst Rd/Plymouth Rd08:008771Sandgate Ave/Plymouth Rd08:0146563Yarra Valley Grammar08:038764Leena Ct/Warranwood Rd08:0444634Warranwood Rd/Wonga Rd08:0522846Warranwood Rd/Wonga Rd08:068761Quambee Reserve/Wonga Rd08:064429Bramley Dr/Tortice Dr08:084065Ganton Ct/Tortice Dr08:084428Cutler Ct/Tortice Dr08:094401Warrandyte Reserve08:02 | 49060 | Nangathan Way/Holloway Rd | 07:54 | | | |
| 8772Midhurst Rd/Plymouth Rd08:008771Sandgate Ave/Plymouth Rd08:0146563Yarra Valley Grammar08:038764Leena Ct/Warranwood Rd08:0444634Warranwood Rd/Wonga Rd08:0522846Warranwood Rd/Wonga Rd08:058762Djundaly Rise/Wonga Rd08:068761Quambee Reserve/Wonga Rd08:064429Bramley Dr/Tortice Dr08:084065Ganton Ct/Tortice Dr08:084428Cutler Ct/Tortice Dr08:094401Warrandyte Reserve08:24 | 46237 | James Milne Dr/Yarra Rd | 07:58 | | | |
| 8771Sandgate Ave/Plymouth Rd08:0146563Yarra Valley Grammar08:038764Leena Ct/Warranwood Rd08:0444634Warranwood Rd/Wonga Rd08:0522846Warranwood Rd/Wonga Rd08:058762Djundaly Rise/Wonga Rd08:068761Quambee Reserve/Wonga Rd08:064429Bramley Dr/Tortice Dr08:084065Ganton Ct/Tortice Dr08:084428Cutler Ct/Tortice Dr08:094401Warrandyte Reserve08:24 | 46239 | Campaspe Dr/Yarra Rd | 07:59 | | | |
| 46563Yarra Valley Grammar08:038764Leena Ct/Warranwood Rd08:0444634Warranwood Rd/Wonga Rd08:0522846Warranwood Rd/Wonga Rd08:058762Djundaly Rise/Wonga Rd08:068761Quambee Reserve/Wonga Rd08:064429Bramley Dr/Tortice Dr08:084065Ganton Ct/Tortice Dr08:084428Cutler Ct/Tortice Dr08:094401Warrandyte Reserve08:24 | 8772 | Midhurst Rd/Plymouth Rd | 08:00 | | | |
| 8764Leena Ct/Warranwood Rd08:0444634Warranwood Rd/Wonga Rd08:0522846Warranwood Rd/Wonga Rd08:058762Djundaly Rise/Wonga Rd08:068761Quambee Reserve/Wonga Rd08:064429Bramley Dr/Tortice Dr08:084065Ganton Ct/Tortice Dr08:084428Cutler Ct/Tortice Dr08:094401Warrandyte Reserve08:24 | 8771 | Sandgate Ave/Plymouth Rd | 08:01 | | | |
| 44634Warranwood Rd/Wonga Rd08:0522846Warranwood Rd/Wonga Rd08:058762Djundaly Rise/Wonga Rd08:068761Quambee Reserve/Wonga Rd08:064429Bramley Dr/Tortice Dr08:084065Ganton Ct/Tortice Dr08:084428Cutler Ct/Tortice Dr08:094401Warrandyte Reserve08:24 | 46563 | Yarra Valley Grammar | 08:03 | | | |
| 22846Warranwood Rd/Wonga Rd08:058762Djundaly Rise/Wonga Rd08:068761Quambee Reserve/Wonga Rd08:064429Bramley Dr/Tortice Dr08:084065Ganton Ct/Tortice Dr08:084428Cutler Ct/Tortice Dr08:094401Warrandyte Reserve08:24 | 8764 | Leena Ct/Warranwood Rd | 08:04 | | | |
| 8762Djundaly Rise/Wonga Rd08:068761Quambee Reserve/Wonga Rd08:064429Bramley Dr/Tortice Dr08:084065Ganton Ct/Tortice Dr08:084428Cutler Ct/Tortice Dr08:094401Warrandyte Reserve08:24 | 44634 | Warranwood Rd/Wonga Rd | 08:05 | | | |
| 8761Quambee Reserve/Wonga Rd08:064429Bramley Dr/Tortice Dr08:084065Ganton Ct/Tortice Dr08:084428Cutler Ct/Tortice Dr08:094401Warrandyte Reserve08:24 | 22846 | Warranwood Rd/Wonga Rd | 08:05 | | | |
| 4429Bramley Dr/Tortice Dr08:084065Ganton Ct/Tortice Dr08:084428Cutler Ct/Tortice Dr08:094401Warrandyte Reserve08:24 | 8762 | Djundaly Rise/Wonga Rd | 08:06 | | | |
| 4065Ganton Ct/Tortice Dr08:084428Cutler Ct/Tortice Dr08:094401Warrandyte Reserve08:24 | 8761 | Quambee Reserve/Wonga Rd | 08:06 | | | |
| 4428Cutler Ct/Tortice Dr08:094401Warrandyte Reserve08:24 | 4429 | Bramley Dr/Tortice Dr | 08:08 | | | |
| 4401 Warrandyte Reserve 08:24 | 4065 | Ganton Ct/Tortice Dr | 08:08 | | | |
| | 4428 | Cutler Ct/Tortice Dr | 08:09 | | | |
| | 4401 | Warrandyte Reserve | 08:24 | | | |
| 44633 Warrandyte High School 08:30 | 44633 | Warrandyte High School | 08:30 | | | |

Ventura

Warrandyte Secondary College Route: 2702 | Morning



TURN DIRECTIONS

Via Exeter Road, right, Lyons Road, left Holloway Road, left Nangathan Way, left Yarra Road, right Plymouth Road, right Warranwood Road, left Wonga Road, right Tortice Drive, right Ringwood-Warrandyte Road, left Milne Road, right Berringa Road, left Park Road, right Knees Road, right, Stintons Road, left, Knees Road, into Beauty Gully Road, right Harris Gully Road, left Heidelberg-Warrandyte Road

To view our list of live tracked services, visit www.venturabus.com.au

Times listed are estimated times only, it is advised to arrive at your stop earlier than the listed time to avoid missing your bus.

You can also download the Ventura Tracker app to view real time bus locations of all services







Warrandyte Secondary College Route: 2703 | Afternoon

| Stop ID | Stop Name | Time | Stop ID | Stop Name | Time |
|---------|--------------------------------|-------|---------|-----------|------|
| 44633 | Warrandyte High School | 15:30 | | | |
| 46591 | Parkwood Secondary College | 15:52 | | | |
| 4065 | Ganton Ct/Tortice Dr | 15:52 | | | |
| 4064 | Stamford Ct/Tortice Dr | 15:53 | | | |
| 8500 | Quambee Reserve/Wonga Rd | 15:54 | | | |
| 8504 | Warranwood Rd/Bemboka Rd | 15:56 | | | |
| 12776 | Holloway Rd/Lyons Rd | 16:08 | | | |
| 22434 | Griff Hunt Reserve/52 Lyons Rd | 16:08 | | | |
| 12778 | Turkeith Cres/Lyons Rd | 16:08 | | | |
| 12779 | Exeter Rd/Lyons Rd | 16:09 | | | |
| 10187 | Exeter Rd/Maroondah Hwy | 16:10 | | | |
| | | | | | |
| | | | | | |
| | | | | | |
| | | | | | |
| | | | | | |
| | | | | | |
| | | | | | |
| | | | | | |
| | | | | | |
| | | | | | |
| | | | | | |
| | | | | | |
| | | | | | |
| | | | | | |
| | | | | | |
| | | | | | |
| | | | | | |
| | | | | | |
| | | | <u></u> | | |
| | | | | | |

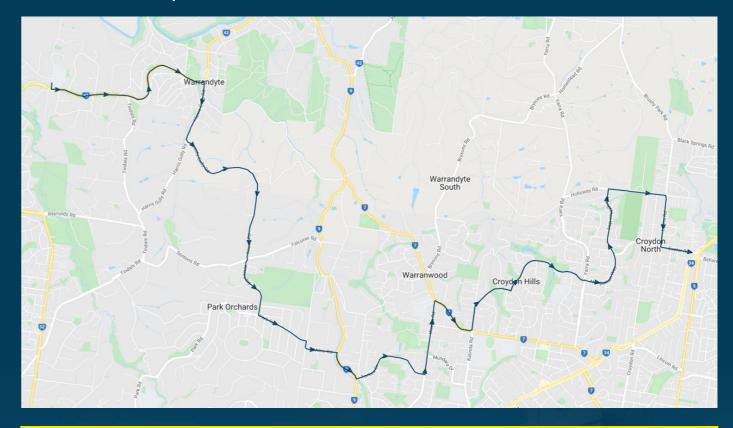
Times listed are estimated times only, it is advised to arrive at your stop earlier than the listed time to avoid missing your bus.

You can also download the Ventura Tracker app to view real time bus locations of all services





Warrandyte Secondary College Route: 2703 | Afternoon



TURN DIRECTIONS

Depart Warrandyte Secondary College via Heidelberg-Warrandyte Road, right Harris Gully Road, left Beauty Gully Road, left Knees Road, left Falconer Road, right Ringwood-Warrandyte Road, left Tortice Drive, left Wonga Road, right Plymouth Road, left Bemboka Road, left Croydon Hills Drive into Nangathan Way, right Holloway Road, right Lyons Road, left Exeter Road, left Maroondah Highway

To view our list of live tracked services, visit www.venturabus.com.au



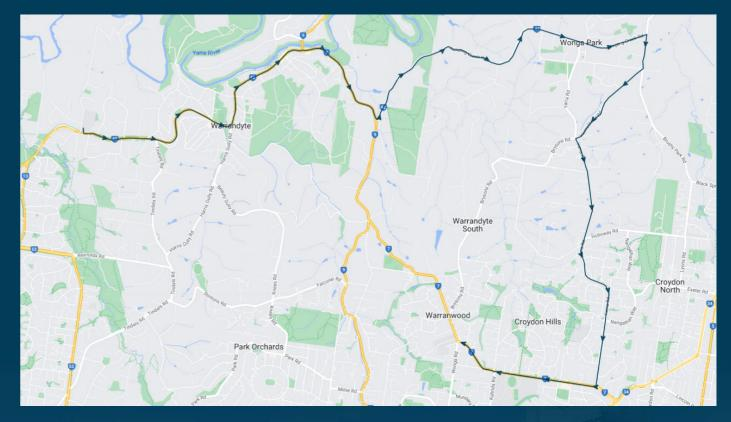


Warrandyte Secondary College Route: 2637 | Afternoon

| Stop ID | Stop Name | Time | Stop ID | Stop Name | Time |
|---------|----------------------------|-------|---------|-----------|------|
| 44633 | Warrandyte High School | 15:30 | | | |
| 11449 | Dudley Rd/Jumping Creek Rd | 15:48 | | | |
| 23190 | 30 Jumping Creek Rd | 15:48 | | | |
| 11448 | Jumping Creek Rd/Homestead | 15:49 | | | |
| 11447 | Toppings Rd/Homestead | 15:50 | | | |
| 14367 | St Johns Rd/Yarra Rd | 15:55 | | | |
| 14368 | 285 Yarra Rd | 15:56 | | | |
| 14369 | Holloway Rd/Yarra Rd | 15:58 | | | |
| 14370 | Charles Smith Dr/Yarra Rd | 15:59 | | | |
| 14371 | Mckerral Pl/Yarra Rd | 16:01 | | | |
| 46237 | James Milne Dr/Yarra Rd | 16:03 | | | |
| 46239 | Campaspe Dr/Yarra Rd | 16:06 | | | |
| 8772 | Midhurst Rd/Plymouth Rd | 16:08 | | | |
| 8771 | Sandgate Ave/Plymouth Rd | 16:09 | | | |
| 46563 | Yarra Valley Grammar | 16:11 | | | |
| 8764 | Leena Ct/Warranwood Rd | 16:14 | | | |
| 44634 | Warranwood Rd/Wonga Rd | 16:15 | | | |



Warrandyte Secondary College Route: 2637 | Afternoon



TURN DIRECTIONS

Depart Warrandyte Secondary School via Heidelberg-Warrandyte Rd, left Yarra St, Onto Ringwood-Warrandyte Rd, left Jumping Creek Rd, right Homestead Rd, right Homestead Rd, left Yarra Rd, right PlymouthRd, right Warranwood Rd.

To view our list of live tracked services, visit www.venturabus.com.au

Times listed are estimated times only, it is advised to arrive at your stop earlier than the listed time to avoid missing your bus.

> You can also download the Ventura Tracker app to view real time bus locations of all services



DT